

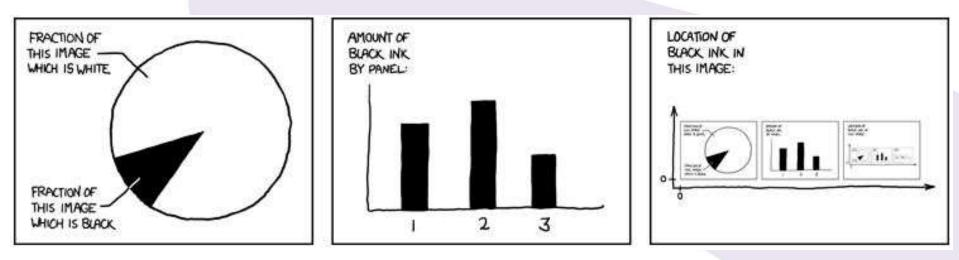
Lower Columbia



## Multivariate Analysis of Ecosystem Monitoring Data 2011-2013

Matthew Schwartz

1-27-2014



XKCD 1/2014 http://xkcd.com/688/

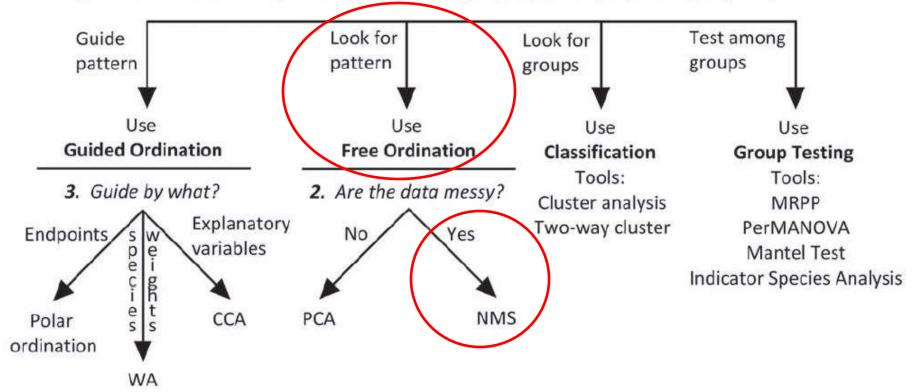
## Overview

- Multivariate analysis
  - What is Ordination/non-Metric Multidimensional Scaling (NMS)
  - Methods
- Results
  - Primary production and water quality
  - Vegetation and water quality
  - Macroinvertebrate abundance and water quality
  - Macroinvertebrate abundance and vegetation
  - Fish abundance and macroinvertebrate abundance

## **Multivariate** Analysis

(Peck 2010)

1. Do you want to test among existing groups, look for groups, look for pattern, or guide pattern?



## Ordination

(McCune and Grace 2002)

- Ordination is simply arranging items along a scale (axis) or multiple axes
- Ordination is most often used in ecology to seek and describe pattern
  - In community ecology, we expect redundancy in species datasets to reflect the effects of the same underlying environmental gradients on different species, resulting in covarying of species' presence and absence

## Ordination

(McCune and Grace 2002)

- Ordination helps to:
  - Select the most important factors from multiple factors
  - Separate strong important patterns from weak ones
  - Reveal unforeseen patterns and suggest unforeseen processes

# Why NMS?

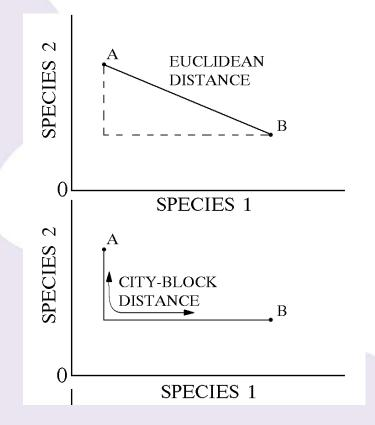
- Well suited to data that are nonnormal or on arbitrary, discontinuous, or otherwise questionable scales
- Main advantages:
  - Avoids the assumption of linear relationships
  - Allows the use of any distance measure or relativization

## **NMS Methods**

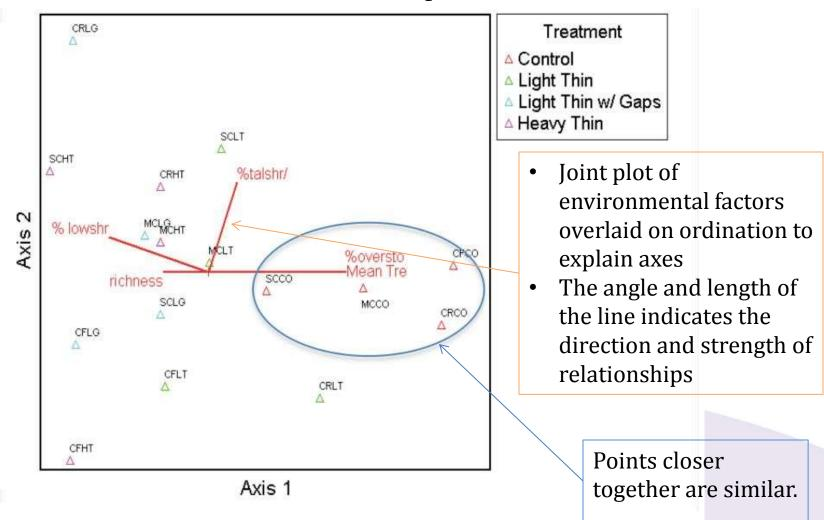
- PC-Ord version 6.14 (McCune and Medford 2011)
- Two Matrices
  - Species matrix and "Environmental" matrix
  - Both matrices must have the same sample units
- Evaluated for outliers
  - Species with no occurrence or occur in <5% of sample (McCune and Medford 2011)
  - Monotonic transform (general log transform)
  - Relativization

## **NMS Methods**

- Distance Measure –Cityblock distance (Sørensen Distance)
- Random starting configuration
  - 250 runs performed with real data
  - Monte Carlo randomization (250 runs) was used to asses the number of significant axes with a low stress solution



NMS Example



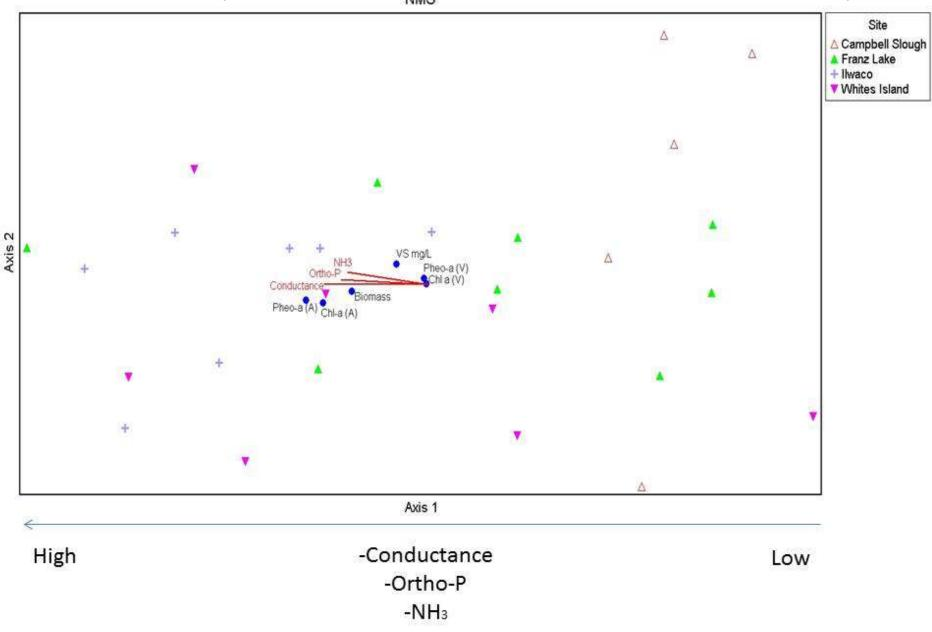
## Results

- Caveats
  - Exploratory Analysis
  - Correlation ≠ Causation
  - Applicable to sites and years included in analysis

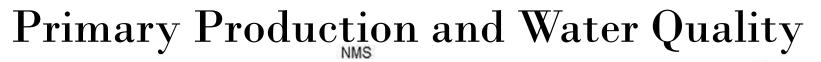
- Sites Included in analysis (n=27)
  - Campbell Slough
  - Franz Lake
  - Ilwaco
  - Whites Island
- Primary Production Measures
  - Periphyton (A) data was represented by Chl-a (A) mg/m<sup>2</sup>, Pheo-a (A) mg/m<sup>2</sup>, and Biomass g/m<sup>2</sup>.
  - Phytoplankton was reported by Chl-a (V) mg/m<sup>3</sup>, Pheoa (V) mg/m<sup>3</sup>, VS mg/L.

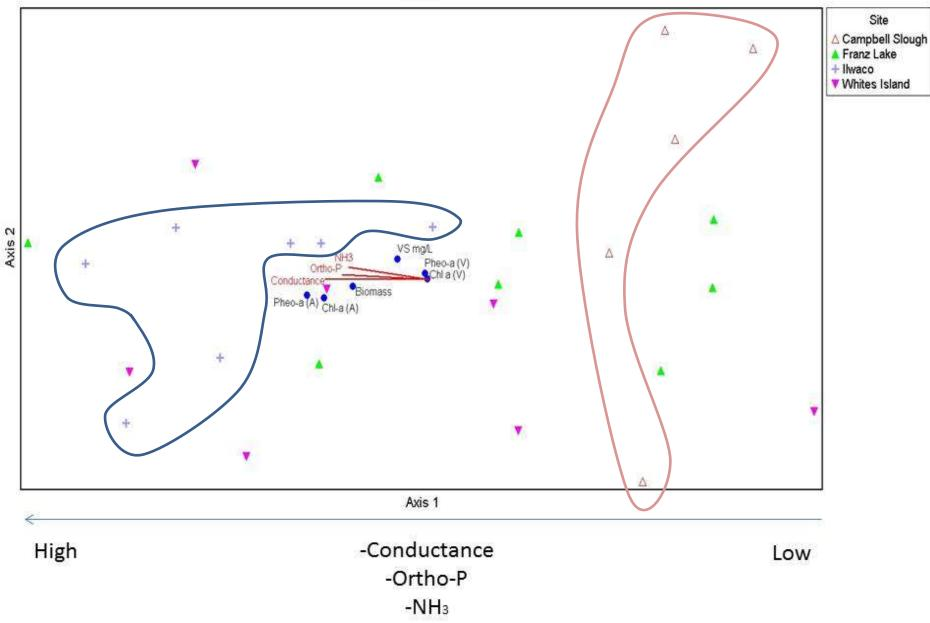
• Water Quality Measures

Month	Total Kjeldahl Nitrogen+
	Nitrate+Nitrite
	(TKN+NO3+NO2)
Year	Orthophosphate (Ortho-P)
Nitrate/Nitrite (NO3/NO2)	Total Phosphate (T-Phos)
Nitrate (NO3)	Total Nitrate+Total Phosphate
	(TN+TP)
Nitrite (NO2)	Temperature
Ammonia (NH3)	Conductance
Total Kjeldahl Nitrogen (TKN)	рН



- Axis one gradients conductance, orthophosphate, and ammonia (NH<sub>3</sub>)
- Measures of Periphyton (A), Chl-a (A) mg/m<sup>2</sup> (r=.953), Pheo-a (A) mg/m<sup>2</sup> (r=.957), and Biomass g/m<sup>2</sup> (r=.861) had a strong positive correlation with axis one.
- Ilwaco correlated with higher levels of conductance, orthophosphate, and ammonia (NH<sub>3</sub>)
- Campbell Slough correlated with lower levels of conductance, orthophosphate, and ammonia (NH<sub>3</sub>)

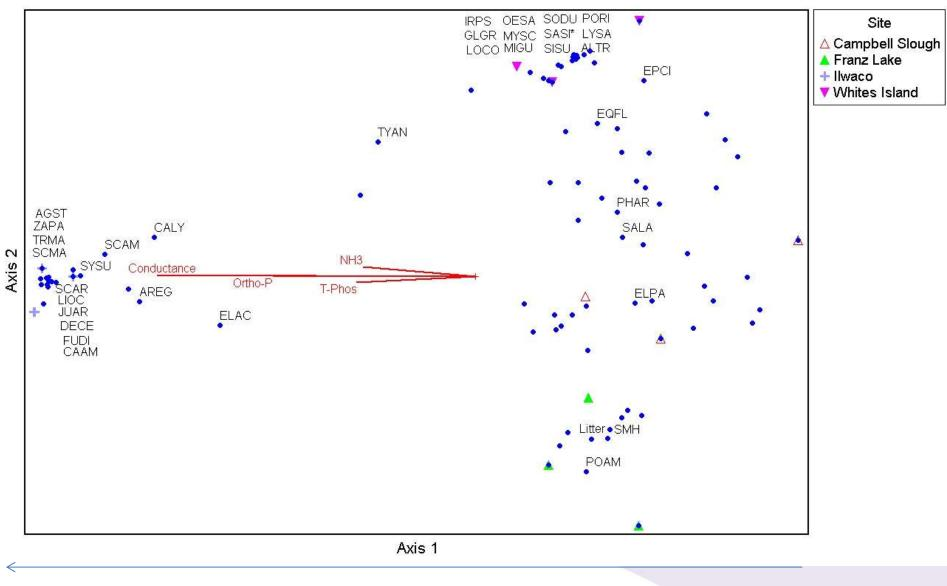




- Sites Included in analysis (n=36)
  - Campbell Slough
  - Franz Lake
  - Ilwaco
  - Whites Island
- Vegetation Measure
  - Percent Cover

Water Quality Measures

Month	Total Kjeldahl Nitrogen+
	Nitrate+Nitrite
	(TKN+NO3+NO2)
Year	Orthophosphate (Ortho-P)
Nitrate/Nitrite (NO3/NO2)	Total Phosphate (T-Phos)
Nitrate (NO3)	Total Nitrate+Total Phosphate
	(TN+TP)
Nitrite (NO2)	Temperature
Ammonia (NH3)	Conductance
Total Kjeldahl Nitrogen (TKN)	рН



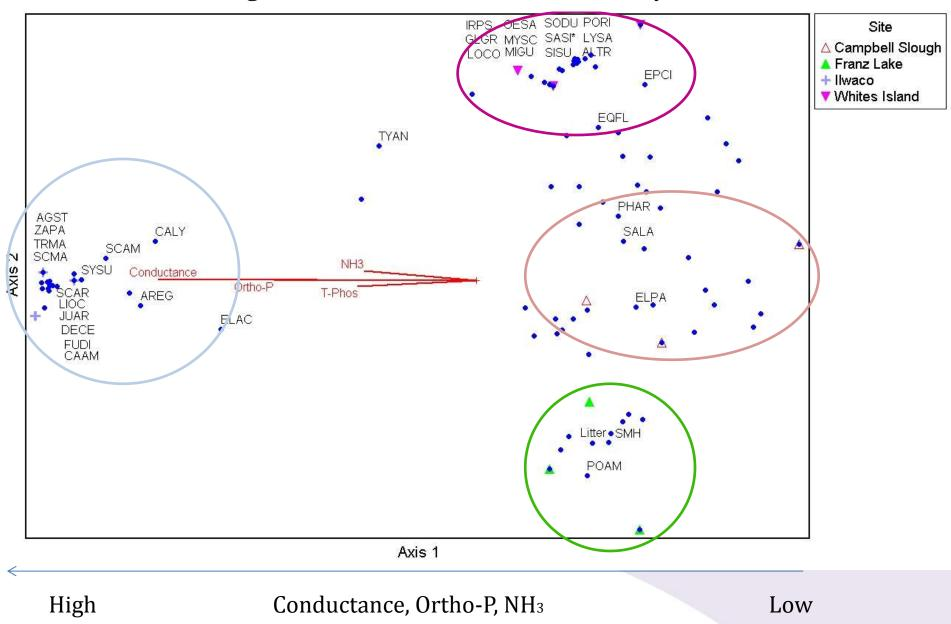
High

#### Conductance, Ortho-P, NH<sub>3</sub>

Low

- A correlation related to conductance (r=-.913), Orthophosphate, ammonia, and total phosphate (r=-.544) (r=-.557) along axis one.
- Ilwaco is associated with native wetland obligate and facultative wet plants and is associated with higher conductance, Orthophospate, total phosphate, and ammonia. AGST, AREG, CAAM (FACW+), CALY (OBL), DECE, (FACW), ELAC (OBL), FUDI (OBL), JUAR, LIOC (OBL), SCAM (OBL), SCAR, SCMA (OBL), SYSU (FACW), TRMA (OBL), ZAPA (OBL)

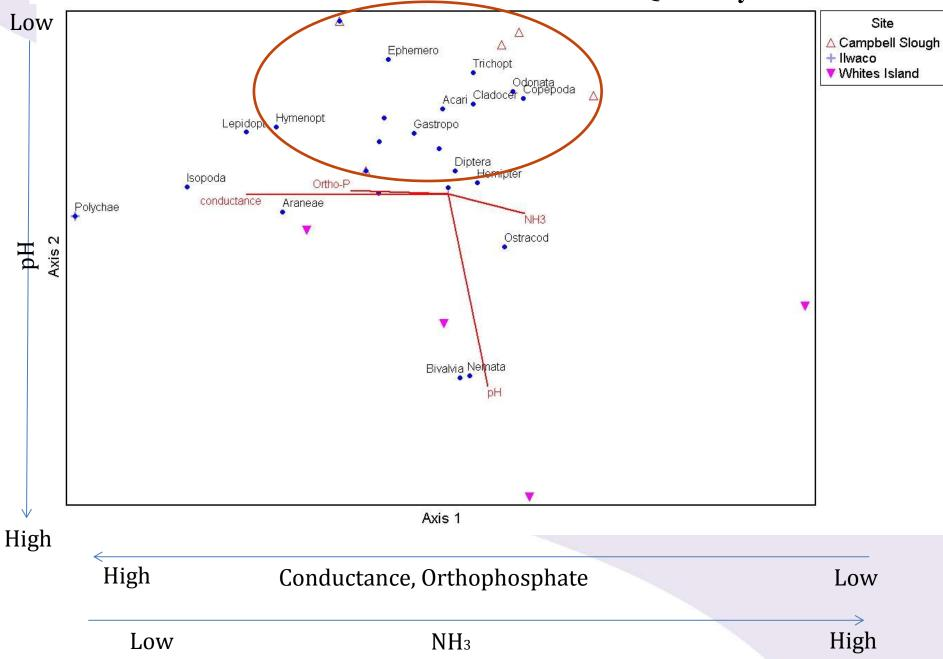
- Native and invasive wetland obligate and facultative wet plants were associated with Campbell Slough and were associated with lower conductance, Orthophosphate, total phosphate, and ammonia. ELPA (OBL), PHAR (FACW, Invasive), SALA (OBL)
- Native and invasive wetland obligate and facultative wet plants were associated with Whites Island. More invasive species were associated with Whites Island than other sites. ALTR (OBL), EPCI (FACW-), EQFL(OBL), GLGR (OBL), IRPS (OBL, invasive), LOCO (FAC, invasive), LYSA (FAC+, invasive), MIGU (OBL), MYSC (FACW, invasive), OESA (OBL), PORI (OBL), SASI\* (FACW), SISU (OBL), SODU (FAC+ invasive), TYAN (OBL, invasive)
- Litter, POAM (OBL), small mixed herbs were associated with Franz Lake.



- Sites Included in analysis (n=10)
  - Campbell Slough
  - Ilwaco
  - Whites Island
- Macroinvertebrate Measure
  - Macroinvertebrates collected in emergent vegetation
  - Macroinvertebrates per meter towed

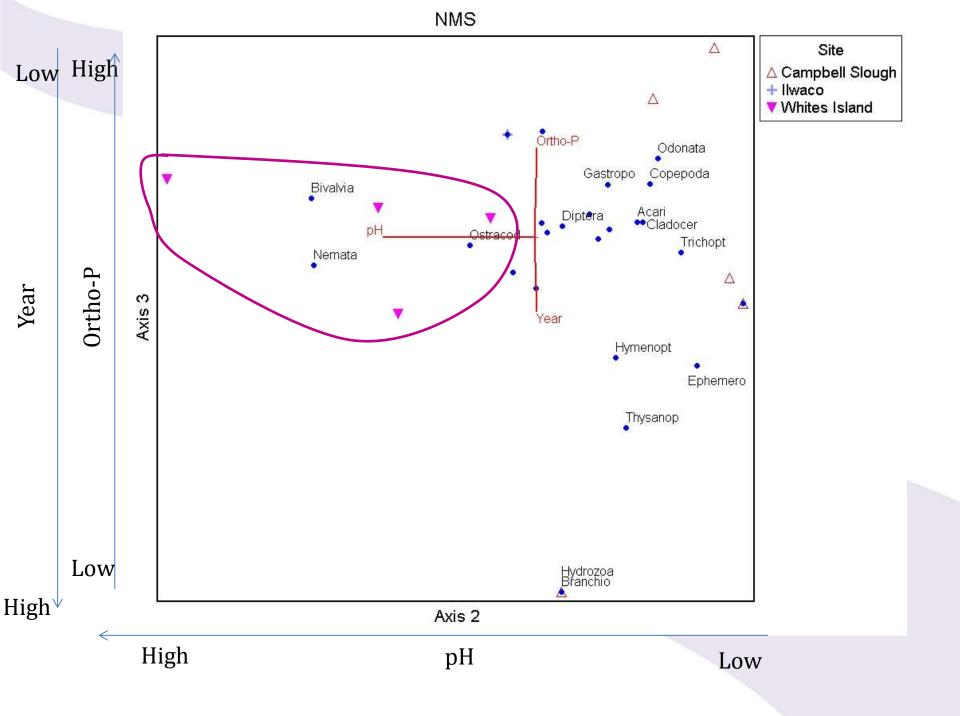
• Water Quality Measures

Month	Total Kjeldahl Nitrogen+
	Nitrate+Nitrite
	(TKN+NO3+NO2)
Year	Orthophosphate (Ortho-P)
Nitrate/Nitrite (NO3/NO2)	Total Phosphate (T-Phos)
Nitrate (NO3)	Total Nitrate+Total Phosphate
	(TN+TP)
Nitrite (NO2)	Temperature
Ammonia (NH3)	Conductance
Total Kjeldahl Nitrogen (TKN)	рН



- A correlation related to conductance (r = .752), orthophosphate, (r = -.516) and ammonia(r = .444) was found with axis one.
- A correlation related to pH (r=-.747) was found with axis two and a correlation related to year (r=-.501) and Ortho-P (r=.555) was associated with axis three.
- Polychae (r=-.683), Isopoda (r=-.709), Lepidotera (r=-.668), Hymenoptera (r=-.582), Araneae (r=-.840) were associated with higher levels of conductance and Ortho-P and lower levels of NH<sub>3</sub>, while Hemipetera (r=.588) followed an opposite trend (Figure XX).

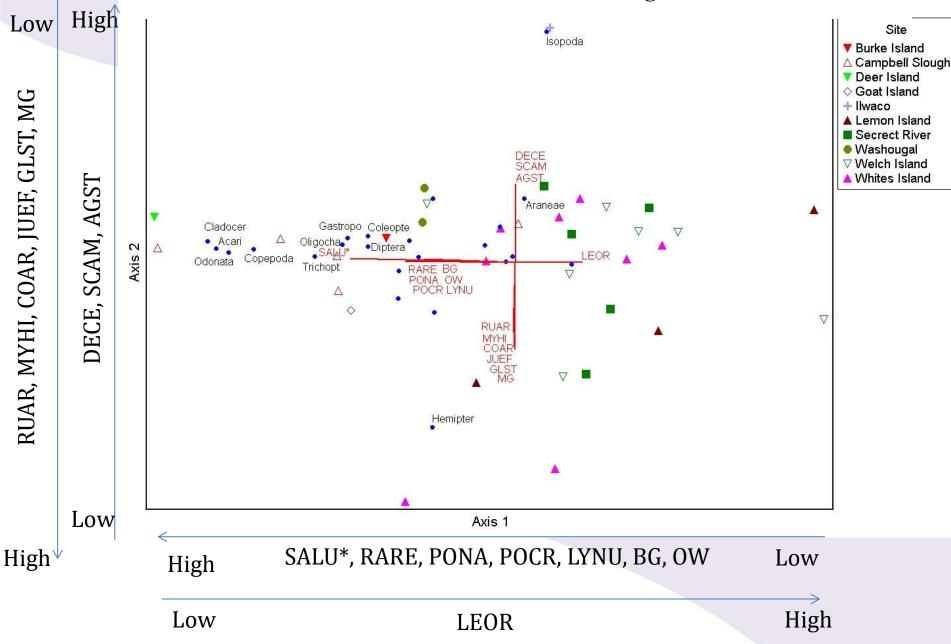
- Acari (r=.806), Cladocera (r=.719), Copepoda (r=.632), Diptera (r=.552), Ephemeroptera (r=.557), Gastropoda (r=.627), Odonata (r=.557), and Trichoptera (r=.688) were associated with lower pH levels, while Bivalvia (r=-.714), Nemata (r=-.747), and Ostrcods (r=-.594) associated with higher pH levels
- Branchiobdellida (r=-.819), Ephemeroptera, (r=-.515), Hydrozoa (r=-.819), Hymenoptera (r=-.536), and Thysanoptera (r=-.873) were associated with later year and less Ortho-P, while Gastopoda (r=.544) followed the opposite trend.



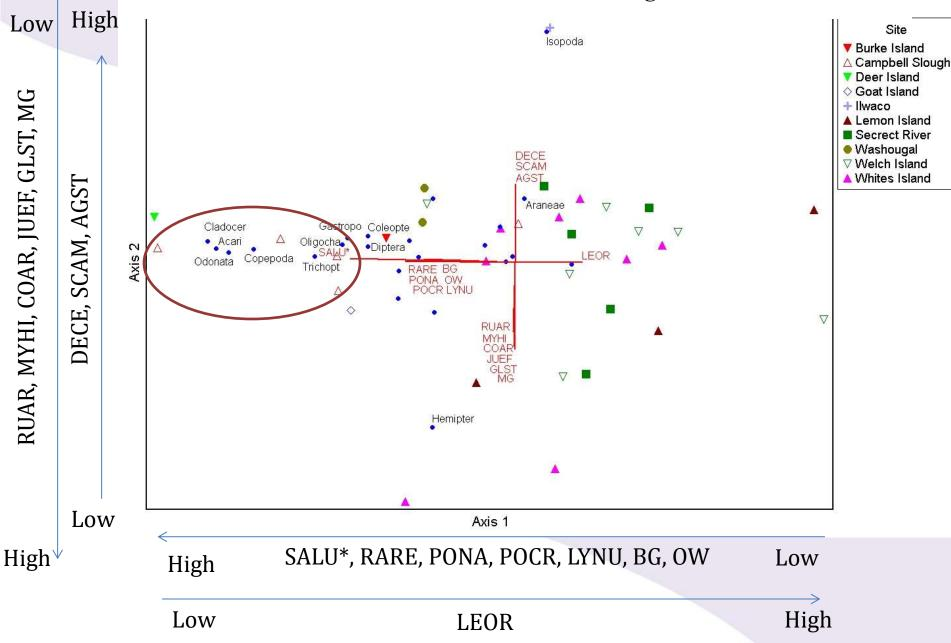
- Acari, Cladocera, Copepoda, Diptera, Ephemeroptera, Gastropoda, Odonata, and Trichoptera, were associated with Campbell Slough.
- Bivalvia, Nemata, and Ostrcods were associated with Whites Island.

- Sites Included in analysis (n=34)
  - Burke Island
  - Campbell Slough
  - Ilwaco
  - Whites Island

- Deer Island
- Goat Island
- Lemon Island
- Welch Island
- Macroinvertebrate Measure
  - Macroinvertebrates collected in emergent vegetation
  - Macroinvertebrates per meter towed
- Vegetation Measure
  - Percent Cover
  - Single data collection event applied to multiple months



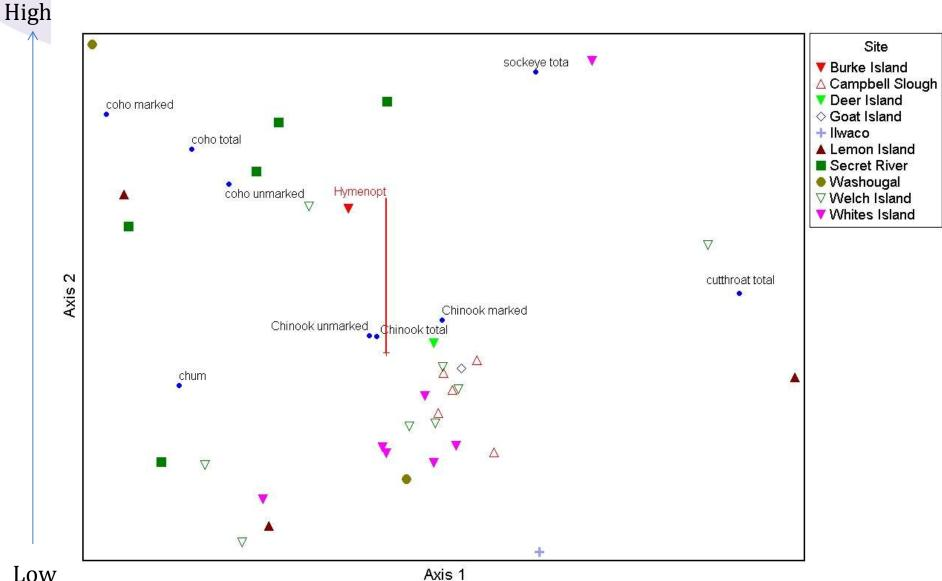
- Copepoda (r=-.741), Cladocera (r=-.682), Diptera (r=-.682), Oligocha (r=-.685), Gastropoda (r=-.514), Odonata (r=-.534), Trichoptera (r=-.598), Acari (r=-.482), and Coleoptera (r=-.464) were associated with higher percent cover of SALU\*, RARE (invasive), PONA, BG, POCR (invasive), OW, LYNU (invasive), and lower percent cover of LEOR.
- Hemiptera (r=-.606) was associated with higher percent cover of RUAR, MYHI, COAR, JUEF, GLST, and MG.
- Araneae (r=.461) and Isopoda (r=.481) were associated with higher percent cover of DECE, SCAM, and AGST (invasive).



- Sites Included in analysis (n=34)
  - Burke Island
  - Campbell Slough
  - Deer Island
  - Goat Island
  - Whites Island

- Ilwaco
- Lemon Island
- Secret River
- Washougal
- Welch Island
- Salmonid Measure
  - Number of fish per  $1000m^2$
- Macroinvertebrate Measure
  - Macroinvertebrates per meter towed

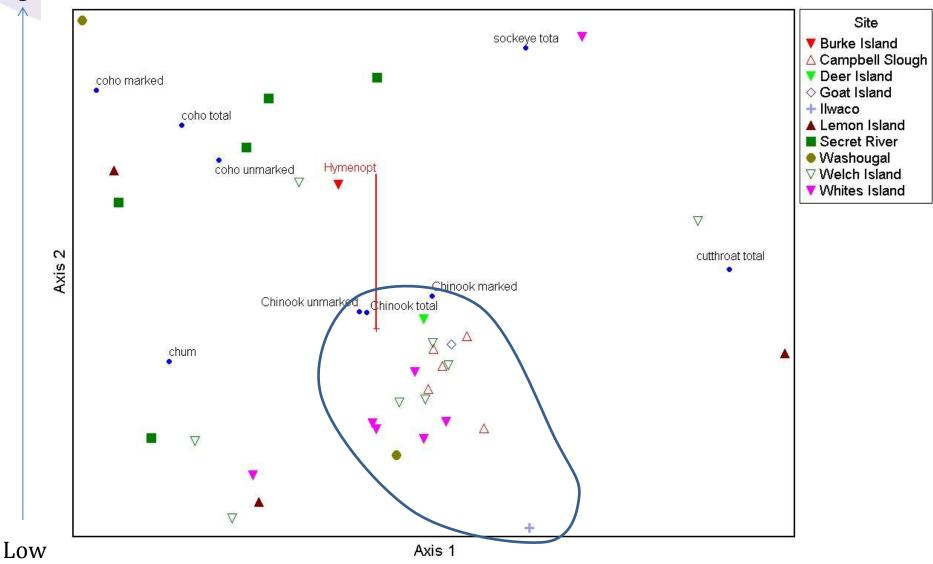
(Macroinvertebrates collected in emergent vegetation)



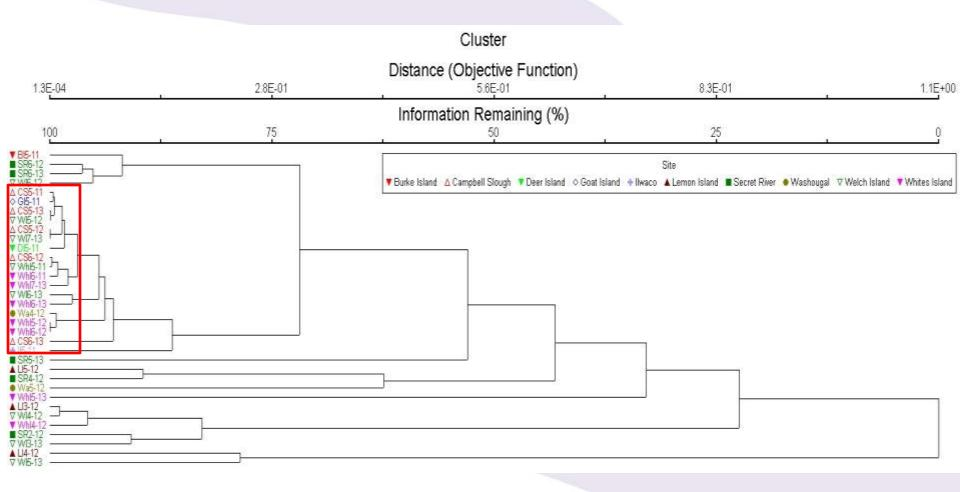
Low

 A moderate correlation related to Hymenoptera abundance (r = .593) was found with marked Chinook (r = .473), unmarked sockeye (r = .543), and unmarked chum (r = -.425)





## **Cluster Analysis**



• Chinook only salmonid captured at sites in box

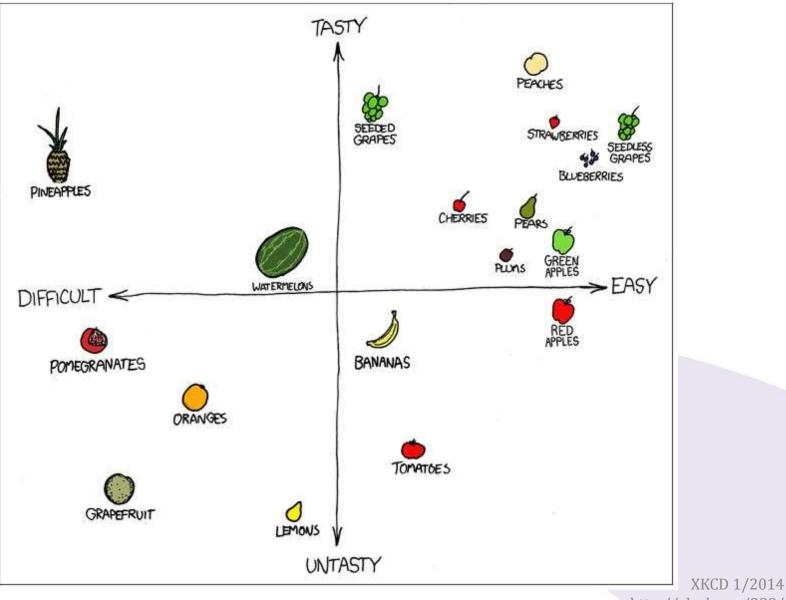
## **Preliminary Conclusions**

- Conductance and Orthophosphate appear to be the strongest water quality gradients.
- More invasive plants are associated mid-river sites (Whites Island and Campbell Slough) than with the extreme lower (Ilwaco) and upper sites (Franz Lake).
- Macro invertebrate abundance does not correlate well with fish abundance
- Higher abundance of unmarked Chinook Salmon at sites with higher salmonid species diversity.

## More Analysis to be done!

- Zooplankton and Phytoplankton/Periphyton
- Vegetation and other environmental variables (SEV, Rkm, sediment accretion)

## **Questions/Comments**



http://xkcd.com/388/