



Cleaning a salmon rearing pond and clipping adipose fins on Coho.











Dissolved Oxygen Testing and Chemical Titration Method









Trapping Mosquitos to Test for West Nile Virus





	Coordinates	Width (ft)	Avg. Velocity (ft/sec)	Max. Velocity (ft/sec)	Avg. Depth (ft)	CFS (VxA=CFS)
1	46.25081N 123.31770°W	7.87	1.63	2.7	0.25	3.21
2	46.25081N 123.31770°W	12.14	0.29	0.7	0.52	1.83
3	46.25075N 123.31768W	13.12	0.68	1.3	0.53	0.4
4	46.25132N 123.31757W	15.12	0.66	1.6	0.32	3.19
5	46.25156N 123.31733W	12.47	0.75	1.8	0.49	4.58
6	46.25154N 123.31684W	18.25	1.33	2.7	0.33	8.01
7	46.15455N 123.18850W	10.5	0.89	2.1	0.29	2.71
8	46.25132N 123.31745W	7.02	1.38	2.7	0.19	1.84
9	46.25841N 123.31438W	9.22	0.48	0.8	0.41	1.81
10	46.25762N 123.31762W	8.86	0.99	2.5	0.25	2.19
11	46.25898N 123.31814W	9.06	0.48	0.41	0.26	1.14
12	46.25957N 123.31839W	8.86	0.66	1.2	0.45	2.63
13	46.25927N 123.31919W	6.56	1.54	3.1	0.33	3.33
14	46.26059N 123.32144W	15.09	0.37	1	0.53	2.95



Culvert Number	Coordinates	Upstrea m	Downstrea m	Extra Comments
Culvert F1	46°25.154N 123°31.68W	Normal	Perched 12"	Both causing erosion in stream bank
Culvert F2	46°25.154N 123°31.68W	Normal	Perched 4"	Both rusted through
Culvert 1	46°15.613N 123°19.319W	Sunk 8"	Perched 15"	
Culvert 2	46°15.613N 123°19.319W	Sunk 26"	Perched 12"	Upstream is dammed all the way across, and water has to flow through the blockage.
Culvert 3	46°15.739N 123°19.710W	Normal	Perched 6"	

matanzeel Dex

	Coordinates	Shade/Sun % Cover Stem Density (#/1/4meter)		Size of Population (ft)	
1	46.25081N 123.31770°W	None	None	None	None
2	46.25081N 123.31770°W	None	None	None	None
3	46.25075N 123.31768W	None	None	None	None
4	46.25132N 123.31757W	None	None	None	None
5	46.25156N 123.31733W	None	None	None	None
6	46.25154N 123.31684W	Half	100	8	18x10
7	46.15455N 123.18850W	Sun	100	5	35x10
8	46.25132N 123.31745W	Sun	100	7	6x23
9	46.25841N 123.31438W	3/4 Shade	100	27	6X60
10	46.25762N 123.31762W	Shade	70	7	9x15
11	46.25898N 123.31814W	Shade	70	6	30x8
12	46.25957N 123.31839W	Shade	70	7	9x15
13	46.25927N 123.31919W	Shade	100	3	1x1
14	46.26059N 123.32144W	Shade	100	6	6x15















- Herbaceous
 Perennial
- Four to eight feet
- Stems round and hollow

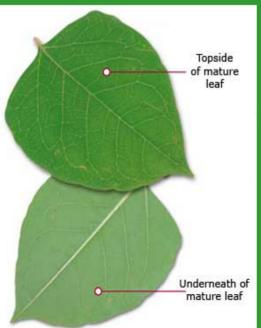


* An herbaceous perennial plant is one that dies back to the ground at the end of the growing season.



- Deltoid shaped
- Alternate
- Form at nodes
- •10 to 15 cm
- Flattened
- Dark green above and lighter green

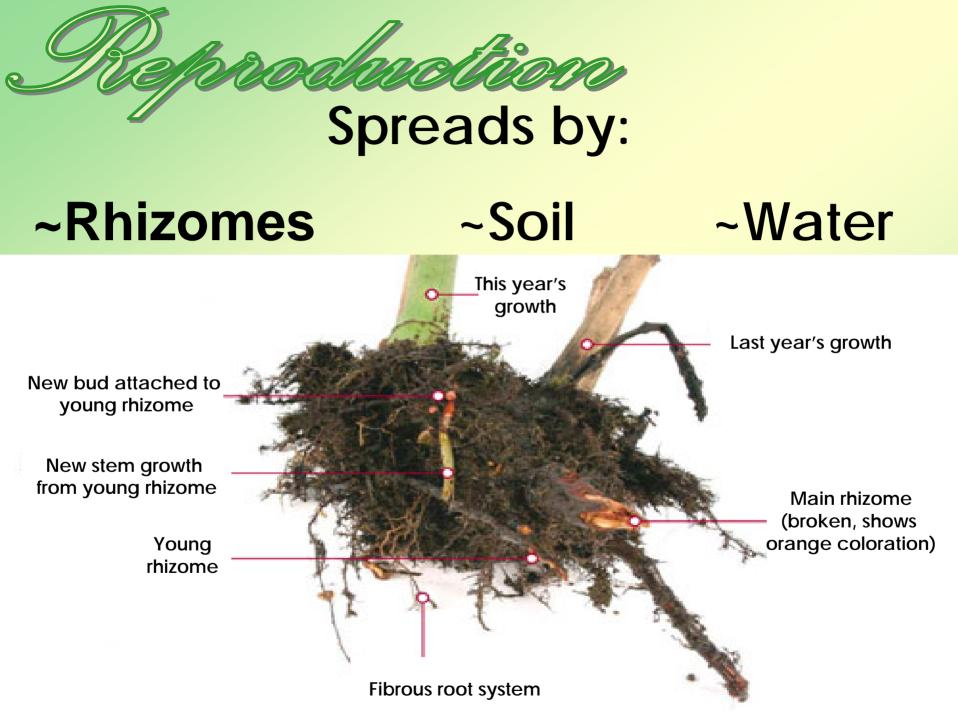
below.





Greenish-white
Bloom in clusters
Bloom at leaf axils
Between August and September.







-Creates a monoculture which prevents native plants from growing.

-When Japanese knotweed starts growing the insects leave because they do not feed on it. This causes a gap in the food chain.









Native in countries in eastern Asia.

It isn't a problem in these countries because Natural predators such as insects and diseases that control the noxious weed naturally.





Lixus Weevil *Lixus Coleopteran*

Bio Contro



Plant Louse Aphalara Psyllid Leaf spot fungus *Pyricularia grisea*





- Used for ornamental purposes.
- The young stems of Japanese Knotweed were used for cooking.







We chose AquaMaster because it contains the glyphosate necessary to kill the plant, but does not contain surfactants, which can clog the fish's gills.

You inject by inserting the needle at a 90 degree angle between the first and second or second and third nodes, then you squeeze the trigger all the way which will deliver a measured dose (5 mL) AquaMaster directly into the stem of the plant.

The injection process in riparian areas has been the most effective control method against plant re-growth.

Plants will normally take up the herbicide within 20 minutes of the injection, moving down the plant and killing the rhizomes. After about 3 weeks, the plant will begin to die.





Glyphosate kills plants by inhibiting enzyme action, which shuts down protein synthesis, and inhibits photosynthesis.

AquaMaster is considered to be less toxic than a number of other herbicides and pesticides. It poses no health risk to humans because it lacks surfactants. Glyphosate is one of the most common chemicals used in herbicides. It is not toxic to humans, but if mixed with a surfactant, it may be harmful if ingested.

Disrupts <u>only</u> the shikimate acid pathway in plants and in effect ceases any and all development within a plant.

Rapidly bonds with soil particles and becomes inactive.

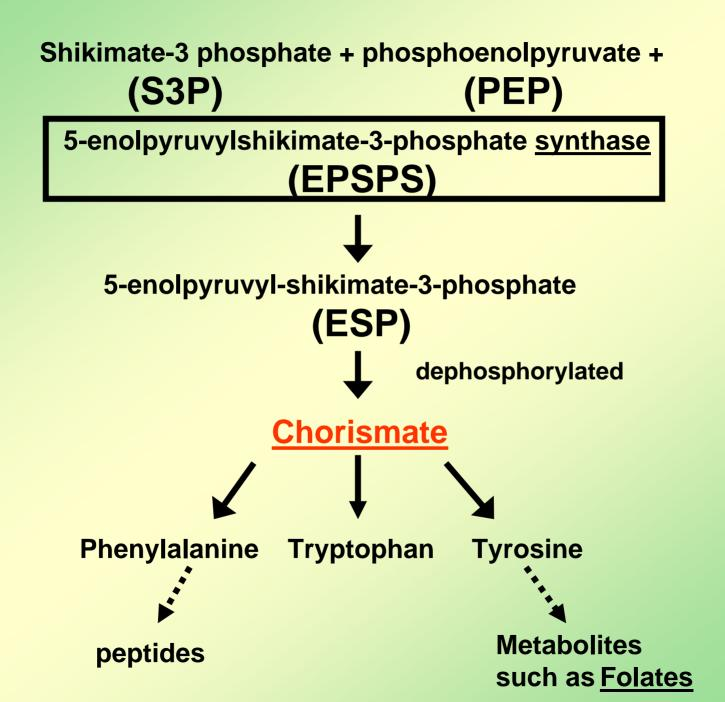
Degraded by bacteria and converted to CO2.

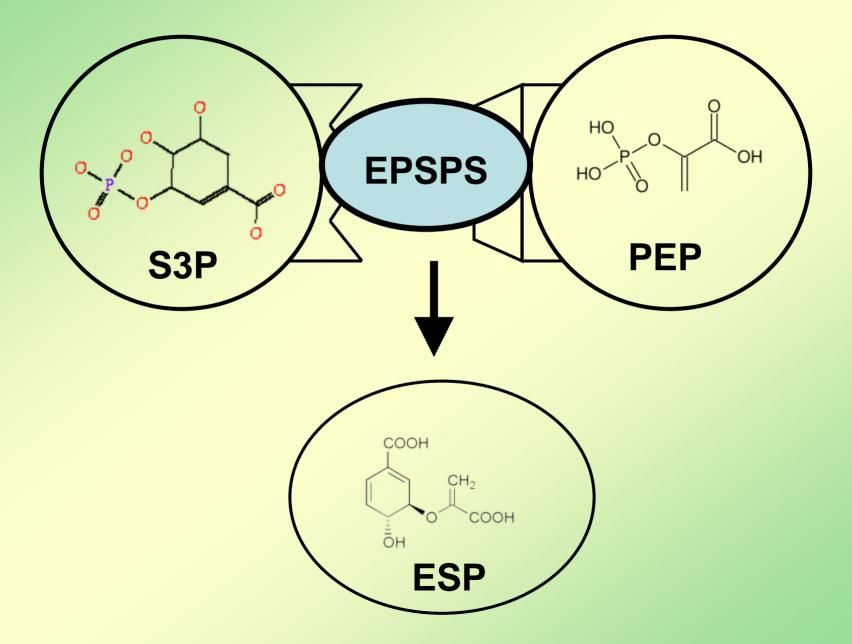
Half-life is generally 3 days.

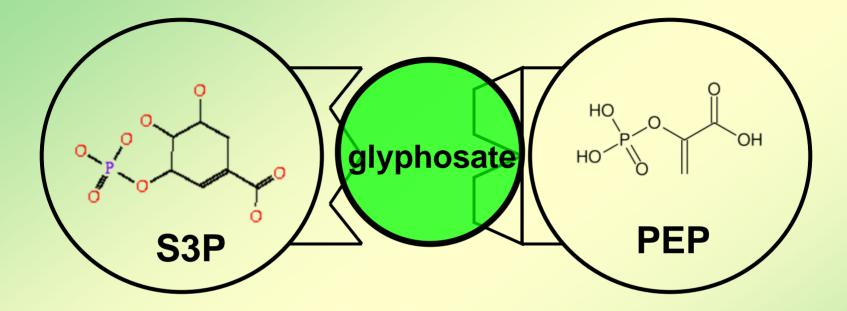


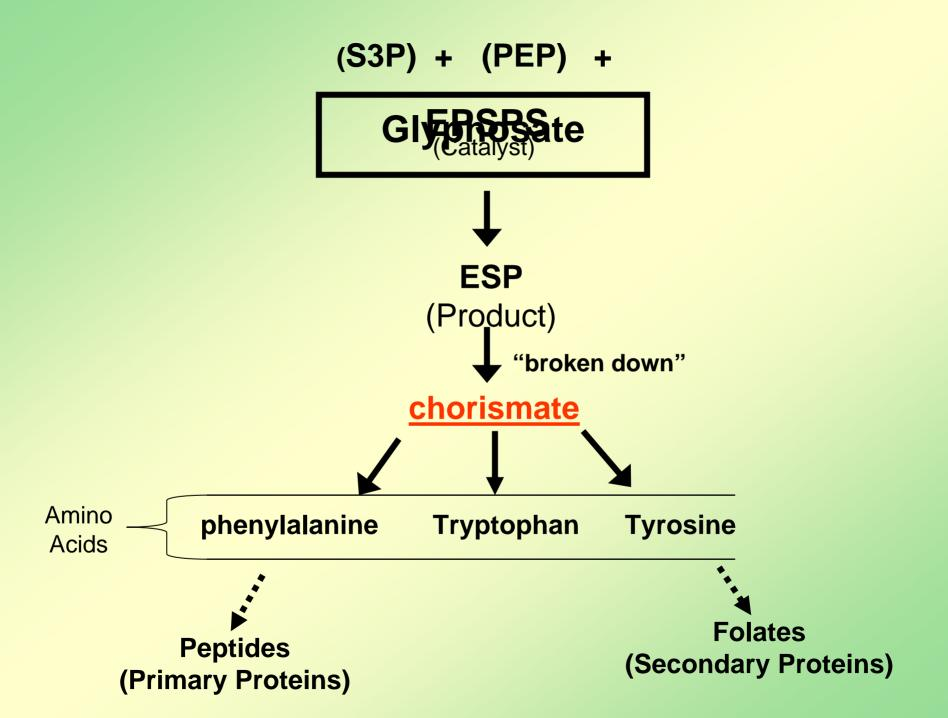
The Shikimate Acid Pathway is found in all higher plants. It is the process by which plants produce amino acids that lead to protein production needed for photosynthesis and growth.

Glyphosate replaces one of the essential chemicals in the shikimate acid pathway. Glyphosate attaches to the PEP and disables it, which shuts down the whole system. By doing this, proteins are not created, which are necessary for photosynthesis. So, in turn, the plant dies.












commonly grows in disturbed areas such as

 *volcanic slopes
 *flooded river banks
 *roadsides

 frequently found in areas with acidic soils





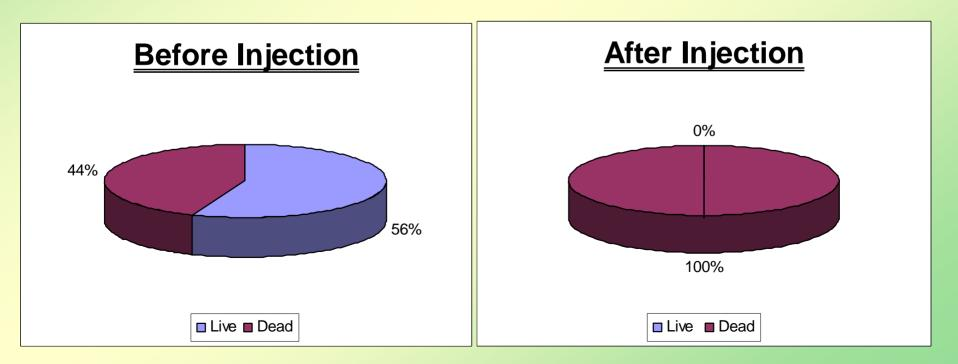


BEFORE





We randomly situated three one square meter plots within our study area. We did this to monitor the glyphosate kill rate of this noxious weed. We inventoried all of the live and dead stems before injection, and again three weeks after injection.



With David and Wade Boyd, we learned a lot about buffer zones, PIPs (perennial initiation points), and harvesting.

lond matha

A buffer zone is the area where trees have to be left. It lies around streams, usually about 50 feet off of each side.

A PIP is a the area by a stream where there is water all year round, so the loggers have to leave a cluster of trees around it.

Loggers will harvest tree stands that are about 40 years old.

We witnessed the installation a culvert and observed several clear cuts.




Manageme

· Thong

Mandaaka

 Mark Standley brought us on this tour and we were able to watch the actual logging process and learn about all the important people and equipment Choker Setter-Wraps chokers around ends of logs that need to be hauled into the landing






Chaser -Releases cabled logs after they are pulled in by the Yarder



-Loads logs onto Log Trucks - Sorts logs


KLINGER

De-limbs logs, and cuts them to length



 Pulls logs from cutting area to landing

 Controls direction, speed, and braking of cable drums



 Used primarily to haul logs that need to be completely suspended in air Allen demonstrated to us how to use a flow meter and a staida rod.

Theaker: Aller

The flow meter is used to measure how fast the stream is flowing. It calculates in feet per second.

The stadia rod was used for stream reach. It would assist us in measuring the volume of water in the creek and the overall carrying capacity.

Flow Meter











Hancock Forest Management **David and Wade Boyd** Wahkiakum Community Foundation **Pacific University** Lower Columbia River Estuary Partnership Jerry Debriae Logging Company **Mark Standley and Lonnie Webb** National Fish and Wildlife Foundation **Columbia Land Trust JBH Wildlife Refuge** Wahkiakum School District **Naselle/Grays River School District CREST - Americorps Workforce Development Council Bradwood Landing** John Doumit **George Hanigan US Fish and Wildlife** WA Dept of Fish and Wildlife **Monsanto Chemicals** Pete Ringin - Wahkiakum Public Works Dept