# Don't Look Up:

Practical Methods for Incorporating Satellite Data in Monitoring Columbia River Ecosystems

\*Austin Hudson<sup>1,4</sup>, Matthew Brand<sup>2</sup>, Heida Diefenderfer<sup>2</sup>, Stefan Talke<sup>3</sup>, David Jay<sup>4</sup>, Will Templeton<sup>5</sup>, Maggie Mckeon<sup>2</sup>

<sup>1</sup>Fluvial Designs & Consulting, Mosier, OR

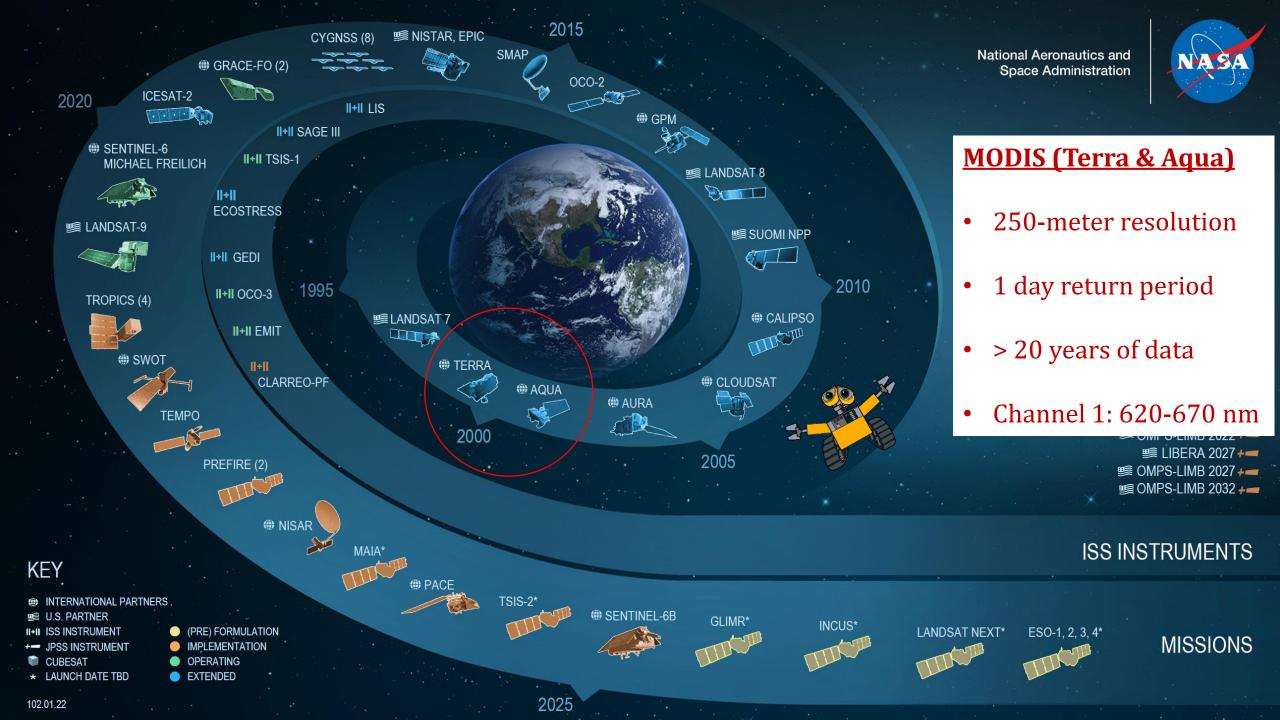
<sup>2</sup>Pacific Northwest National Laboratory, Sequim, WA

<sup>3</sup>California Polytechnic State University, San Luis Obispo, CA

<sup>4</sup>Portland State University, Portland, OR

<sup>5</sup>Coastal Geologic Services, Bellingham, WA

\*Presenting author (email: fluvialdesigns@gmail.com)



#### **MODIS (Terra & Aqua)**

- 250-meter resolution
- 1 day return period
- > 20 years of data
- Channel 1: 620-670 nm

些 LIBERA 2027 + ■

S OMPS-LIMB 2027 +-

S OMPS-LIMB 2032 ≠

#### **ISS INSTRUMENTS**

LANDSAT NEXT\*



**MISSIONS** 

10

Estimates of MODIS-based turbidity vs. in situ measurements

In situ (ntu)

(Hudson et al. 2017)

15

20





CLARREO-PF

PREFIRE (2)

JPSS INSTRUMENT CUBESAT **OPERATING** 

**SWOT** 

\* LAUNCH DATE TBD EXTENDED

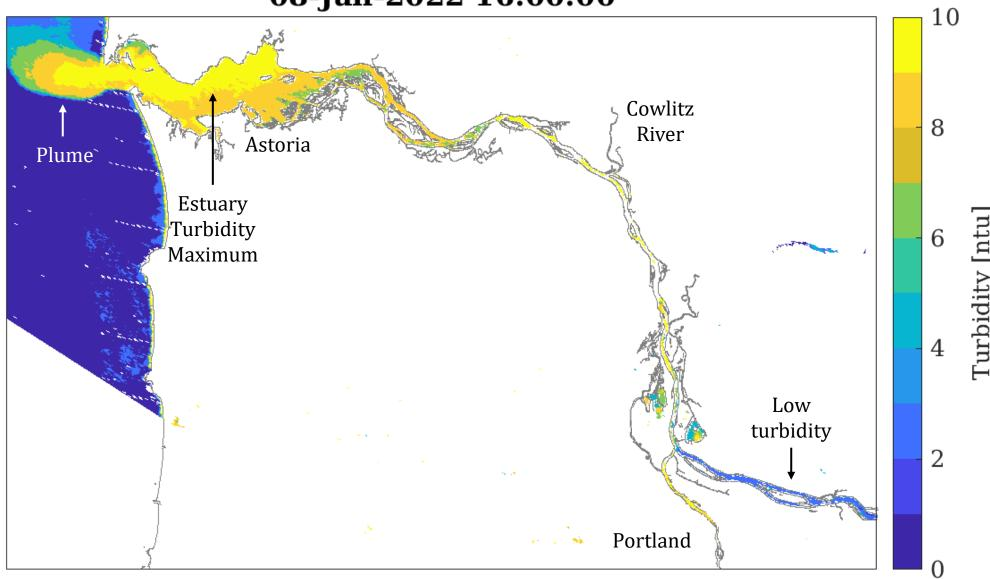
INTERNATIONAL PARTNERS

ISS INSTRUMENT

2025

**KEY** 

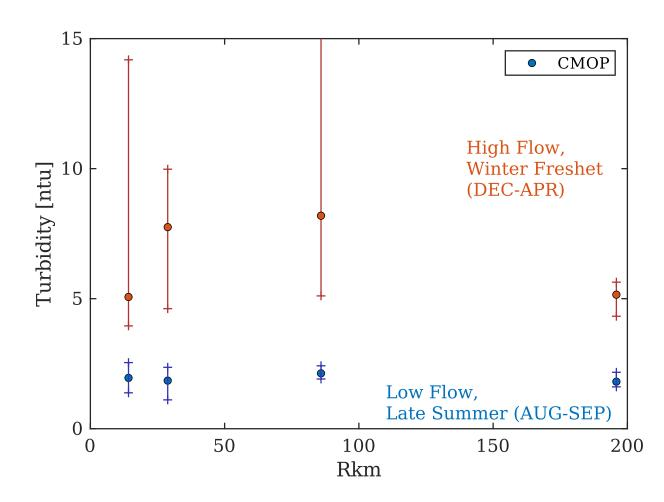
#### 08-Jan-2022 16:00:00



#### Resolving Spatial Patterns

How does turbidity change with river discharge?

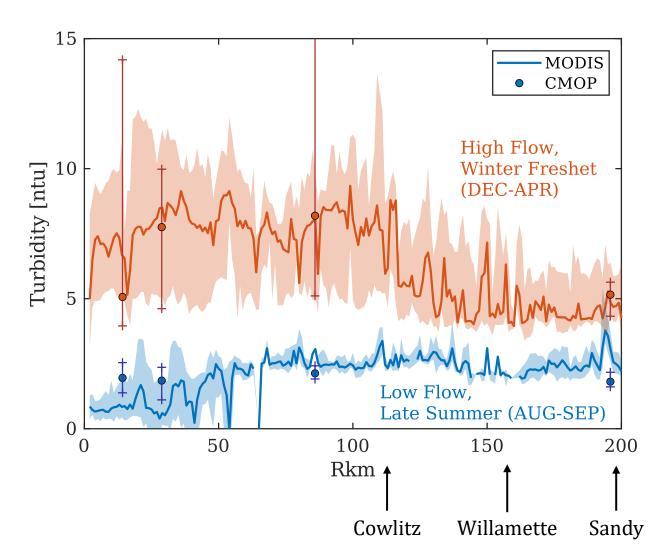
Data collected by CMOP and averaged between 2015 and 2022



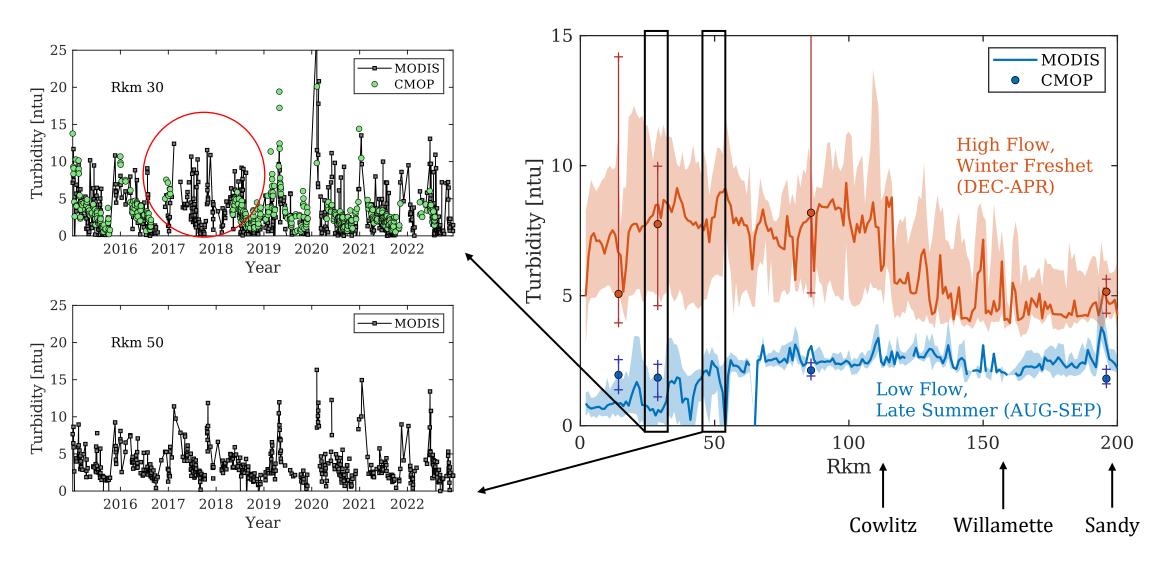
### Resolving Spatial Patterns

How does turbidity change with river discharge?

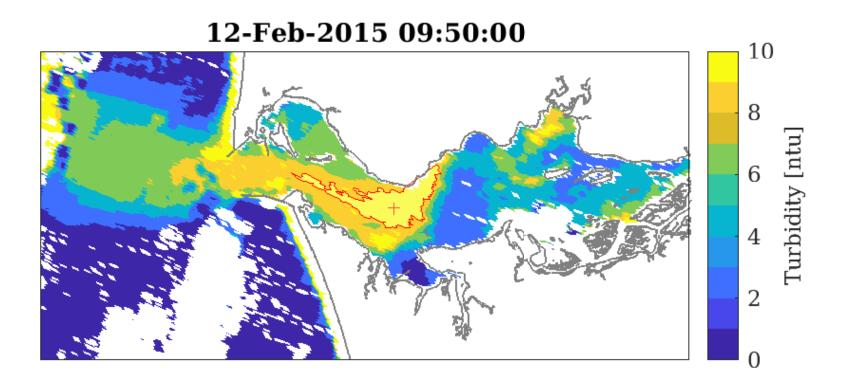
Data averaged between 2015 and 2022

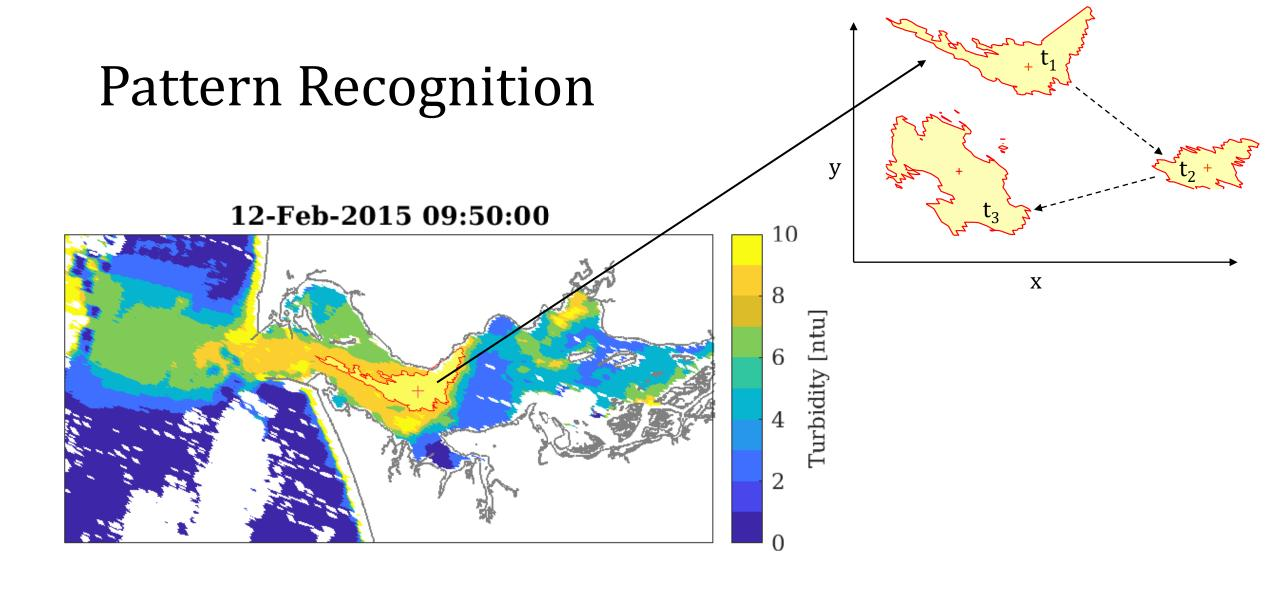


## Filling Data Gaps



### Pattern Recognition





# Don't Look Up:

Practical Methods for Incorporating Satellite Data in Monitoring Columbia River Ecosystems

\*Austin Hudson<sup>1,4</sup>, Matthew Brand<sup>2</sup>, Heida Diefenderfer<sup>2</sup>, Stefan Talke<sup>3</sup>, David Jay<sup>4</sup>, Will Templeton<sup>5</sup>, Maggie Mckeon<sup>2</sup>

<sup>1</sup>Fluvial Designs & Consulting, Mosier, OR

<sup>2</sup>Pacific Northwest National Laboratory, Sequim, WA

<sup>3</sup>California Polytechnic State University, San Luis Obispo, CA

<sup>4</sup>Portland State University, Portland, OR

<sup>5</sup>Coastal Geologic Services, Bellingham, WA

\*Presenting author (email: fluvialdesigns@gmail.com)